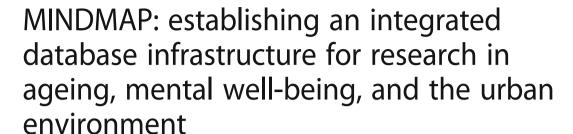
# STUDY PROTOCOL

**Open Access** 





Mariëlle A. Beenackers<sup>1\*†</sup>, Dany Doiron<sup>2,3,4†</sup>, Isabel Fortier<sup>2</sup>, J. Mark Noordzij<sup>1</sup>, Erica Reinhard<sup>5</sup>, Emilie Courtin<sup>5</sup>, Martin Bobak<sup>6</sup>, Basile Chaix<sup>7,8</sup>, Giuseppe Costa<sup>9,10</sup>, Ulrike Dapp<sup>11,12</sup>, Ana V. Diez Roux<sup>13</sup>, Martijn Huisman<sup>14</sup>, Emily M. Grundy<sup>15</sup>, Steinar Krokstad<sup>16,17</sup>, Pekka Martikainen<sup>18</sup>, Parminder Raina<sup>19</sup>, Mauricio Avendano<sup>7</sup> and Frank J. van Lenthe<sup>1,20</sup>

#### **Abstract**

**Background:** Urbanization and ageing have important implications for public mental health and well-being. Cities pose major challenges for older citizens, but also offer opportunities to develop, test, and implement policies, services, infrastructure, and interventions that promote mental well-being. The MINDMAP project aims to identify the opportunities and challenges posed by urban environmental characteristics for the promotion and management of mental well-being and cognitive function of older individuals.

**Methods:** MINDMAP aims to achieve its research objectives by bringing together longitudinal studies from 11 countries covering over 35 cities linked to databases of area-level environmental exposures and social and urban policy indicators. The infrastructure supporting integration of this data will allow multiple MINDMAP investigators to safely and remotely co-analyse individual-level and area-level data.

Individual-level data is derived from baseline and follow-up measurements of ten participating cohort studies and provides information on mental well-being outcomes, sociodemographic variables, health behaviour characteristics, social factors, measures of frailty, physical function indicators, and chronic conditions, as well as blood derived clinical biochemistry-based biomarkers and genetic biomarkers. Area-level information on physical environment characteristics (e.g. green spaces, transportation), socioeconomic and sociodemographic characteristics (e.g. neighbourhood income, residential segregation, residential density), and social environment characteristics (e.g. social cohesion, criminality) and national and urban social policies is derived from publically available sources such as geoportals and administrative databases.

The linkage, harmonization, and analysis of data from different sources are being carried out using piloted tools to optimize the validity of the research results and transparency of the methodology.

(Continued on next page)

<sup>&</sup>lt;sup>1</sup>Department of Public Health, Erasmus MC, University Medical Center Rotterdam, P.O. Box 2040, 3000, CA, Rotterdam, The Netherlands Full list of author information is available at the end of the article



<sup>\*</sup> Correspondence: m.beenackers@erasmusmc.nl

<sup>†</sup>Equal contributors

(Continued from previous page)

**Discussion:** MINDMAP is a novel research collaboration that is combining population-based cohort data with publicly available datasets not typically used for ageing and mental well-being research. Integration of various data sources and observational units into a single platform will help to explain the differences in ageing-related mental and cognitive disorders both within as well as between cities in Europe, the US, Canada, and Russia and to assess the causal pathways and interactions between the urban environment and the individual determinants of mental well-being and cognitive ageing in older adults.

Keywords: Ageing, Mental well-being, Urban health, Database, Data integration, Cohort studies

## **Background**

From 1990 to 2010, the burden of mental ill-health increased by 38%, an increase mostly attributable to population ageing [1]. Mental disorders in old age lead to impairments in the ability to function socially, decreased quality of life, and increased risk of health problems and comorbidities. Poor mental well-being in later life carries significant social and economic impacts on families and societies, imposing a substantial burden on health and social care services [1]. Mental disorders associated with ageing, therefore, have become a key priority for public health policy and prevention.

Today, over 70% of Europeans and over 80% of North Americans reside in cities [2]. While urbanization is expected to increase in these regions over the coming decades, there is limited understanding of the critical contribution of the urban environment to mental well-being in ageing societies. Cities pose major challenges for older citizens, but also offer opportunities to develop, test, and implement policies, services, infrastructure, and interventions that promote mental well-being. The MINDMAP project, building on a novel database infrastructure, aims to identify the opportunities and challenges posed by urban environmental characteristics for the promotion and management of mental well-being and cognitive function of older individuals.

Funded from 2016 to 2020 by the Horizon2020 programme of the European Commission, MINDMAP aims to achieve its research objectives by bringing together ten longitudinal studies from eight European countries, the United States (US), Canada and Russia (in total over 35 cities of different sizes) linked to databases of area-level environmental exposures and social and urban policy indicators. Linking micro- (i.e. individual), meso- (i.e. neighbourhood), and macro- (i.e. city or national) level data enables MINDMAP to investigate the causal pathways and multi-level interactions between characteristics of the urban environment and the behavioural, social, and biological determinants of mental well-being and cognitive function in older adults.

Compared to studies based on a single country or city, integrating data from cohort studies in multiple cities offers many advantages for research exploring the

impact of the urban environment on mental well-being. Harmonizing information across international cohort studies and combining them with data from different sources (physical, social and socioeconomic environmental characteristics, policy indicators) allows examining contextual determinants of variation in mental wellbeing across different populations and exploring the impact of neighbourhood, urban, and national policies for the prevention of mental disorders in older people. Furthermore, integrating data increases sample sizes and statistical power necessary to identify high-risk population subgroups, study relatively rare health conditions, unravel causal pathways and explore interactions between risk factors. Finally, and potentially most relevant for studies investigating environmental influences on health, integrating data from different geographical locations increases the variation in environmental characteristics and policies that influence mental wellbeing and cognitive function both within as well as between cities.

The MINDMAP database infrastructure will support these research objectives by integrating data from multiple sources and providing investigators with a platform to analyse it. The infrastructure will allow multiple MINDMAP investigators to safely and remotely coanalyse data from multiple sources and across different populations. Integration of different data sources will facilitate analyses exploring the importance of individual- and area-level determinants of mental well-being and cognitive function.

### Methods/design

## Participating institutions and cohort studies

Research centres and longitudinal cohort studies from across Europe and North America are involved in the MINDMAP consortium.

Thirteen research teams with a wide range of expertise are contributing to the MINDMAP project (see Additional file 1). MINDMAP also brings together ten ongoing longitudinal ageing cohort studies from eight European countries, the US, Canada, and Russia (Table 1). The European cohort studies appropriately

Table 1 Overview of MINDMAP participating cohort studies

Name	Type of study	Number of Participants	Country	Main study locations	Baseline	Last follow-up
Canadian Longitudinal Study on Aging (CLSA) [34]	Cohort	50,000	Canada	Victoria, Vancouver, Surrey, Calgary, Winnipeg, Hamilton, Ottawa, Montréal, Sherbrooke, Halifax, St. John's	2008	Ongoing (until 2018)
Health and Living Conditions of the Population of Eindhoven and Surroundings (Gezondheid en Levens Omstandigheden Bevolking Eindhoven en omstreken; GLOBE) [35]	Cohort	18,973	Netherlands	Eindhoven and surroundings	1991	2016
The Health, Alcohol and Psychosocial Factors in Eastern Europe Study (HAPIEE) [36]	Cohort	36,106	Russia Poland Lithuania Czech Republic	Novosibirsk Krakow Kaunas Hradec Kralove, Jihlava, Karvina, Kromeriz, Liberec, Usti nad Labem	2002	2015
Nord-Trøndelag Health Study (HUNT) [37]	Cohort	125,000	Norway	Nord-Trøndelag county	1984	2008
Longitudinal Aging Study Amsterdam (LASA) [38]	Cohort	5132	Netherlands	West (including Amsterdam) East (including Zwolle) South (including Oss)	1992	2014
Longitudinal Urban Cohort Ageing Study (LUCAS) [39]	Cohort	3326	Germany	Hamburg	2000	2017
Multi-Ethnic Study of Atherosclerosis – Neighbourhood (MESA Neighbourhood) [7]	Cohort	6191	United States of America	Forsyth County (NC), Northern Manhattan & the Bronx (NY), Baltimore City & Baltimore County (MD), St. Paul (MN), Chicago (IL), Los Angeles County (CA)	2000	2012
Residential Environment and CORonary Heart Disease Study (RECORD) [40]	Cohort	7290	France	Paris	2007	2015
Rotterdam Study (RS) [41]	Cohort	14,926	Netherlands	Rotterdam (Ommoord)	1989	Ongoing (until 2020)
Turin Longitudinal Study (TLS) [42]	Registry based cohort	2,391,833	Italy	Turin	1971	2015

cover urban areas in all regions including North, Central, Southern, and Eastern Europe (Fig. 1). Several cohort studies additionally include more rural areas, which will be useful for comparative purposes.

### Variables and data sources

MINDMAP is integrating data from numerous sources for different observational units. Individual-level data collected by longitudinal ageing studies will be combined with area-level urban characteristics and local and national policy indicators.

Additional file 2 provides a visual representation of the structure of the MINDMAP project, including all workpackages and their relation to the different data presented below. A detailed overview of data used in the MINDMAP project is provided in Additional file 3. The selection of variables was based on scientific literature and a draft conceptual model on the influence of environmental factors on mental well-being and cognitive function that is being developed by MINDMAP investigators.

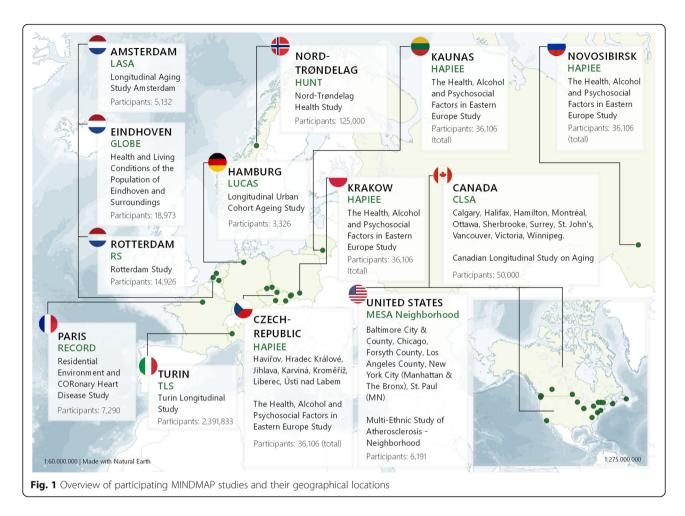
#### Individual-level data

The MINDMAP consortium makes use of baseline and follow-up data collected by 10 participating studies.

## Mental health, mental well-being and cognitive function

The main outcomes of interest within the MINDMAP project are indicators of mental health, mental well-being, and cognitive function. These indicators are measured in the cohort studies at multiple times through questionnaires, interviews, and cognitive tests and include variables covering life satisfaction, quality of life, depression and depressive symptoms, cognitive functioning, anxiety, and loneliness.

Individual-level determinants, mediators and confounders MINDMAP-participating cohort studies have also collected detailed measures of sociodemographic variables, health behaviour characteristics, social factors, as well as measures of frailty and physical function indicators, and chronic conditions (multi-morbidities). An



important feature of the MINDMAP studies is the collection of repeated measurement of determinants of mental well-being and cognitive function in cohort studies of urban residents. Several studies also have information available on blood derived clinical biochemistry-based biomarkers and genetic biomarkers.

#### Area-level data

Area-level information on physical environment characteristics (e.g. green spaces, transportation), socioeconomic and sociodemographic characteristics (e.g. neighbourhood income, residential segregation, residential density), and social environment characteristics (e.g. social cohesion, criminality) and national and urban social policies is derived from publicly available resources.

Physical environmental characteristics Geospatial data is being collected from existing data portals, and city-specific contacts across the MINDMAP study sites. In the European Union, publicly available spatial information has drastically improved thanks to INSPIRE [3], a 2007 European Directive that establishes a data infrastructure for the collection and distribution of spatial

information in the European Union. The European Data Portal [4] was systematically reviewed for all files containing items relevant to mental well-being or intermediary factors for all countries and cities of the participating European cohort studies. In addition, using the European Data Portal, relevant national, regional, and local data portals were identified and are systematically searched for relevant data that is not yet catalogued on the European Data Portal.

Harmonized high-resolution land use data, road infrastructure files, and residential address databases of the general population over the study territory were obtained for all European MINDMAP cities. For its land use data, MINDMAP extracted data from the European Urban Atlas [5]. This data is derived from satellite imagery and consists of 21 distinct categories, which capture a city's land use (including public green areas). This data is being used to calculate individual 'greenness' exposure. In combination with the infrastructure information, measures such as nearest road network distance to urban green spaces are also being calculated. Point data of all residential addresses is used to determine population density. Information on facilities, transportation, and pollution

have been obtained for a subset of cities from local and national data portals and are used to derive measures such as exposure to pollutants, access to public transport and availability of facilities.

The CLSA is part of the Canadian Urban Environmental Health Research Consortium (CANUE), a pan-Canadian initiative which is gathering and developing measures of environmental characteristics such as greenness, walkability, air pollution, and socioeconomic conditions for every neighbourhood across Canada [6]. As they become available, environmental characteristics developed within CANUE will be linked to CLSA cohort data. For our US cohort study, we will use the area-level geospatial data collected within the MESA neighbourhood study, which was specifically designed to study environmental influences on health [7].

Socioeconomic, sociodemographic and social environmental characteristics Area level variables on neighbourhood socioeconomic measures (e.g. average income, proportion of rental housing), sociodemographic composition (e.g. proportion of older people, residential segregation), and social interaction indicators (e.g. proxies of social cohesion, criminality) are also being derived from publicly available sources such as the local and national statistics agencies and local governments.

National and local policies Data on national and subnational policies that range from proximal to more distal influences on the mental well-being of older people in an urban environment has been collected within the MINDMAP project to evaluate the effects of public policies on mental well-being outcomes. Existing, cross-city and cross-national databases such as the Social Insurance Entitlements Dataset (SIED) [8], the Labour Market Reforms (LABREF) database [9], the Eurostat databases [10], and the OECD Long Term Care database [11] were the principal sources for social policies such as old age pensions and social care. Urban policy indicators, such as transportation affordability and accessibility indicators, were collected for each MINDMAP city from the Eurostat Urban Audit database [12] and the OECD Metropolitan Indicators database [13]. Mental health policy indicators, such as mental health system governance, resources and services were collected at the national level for European countries from the Eurostat Health Indicators database and the European Health for All database [14], and for all countries from the WHO Mental Health Atlas Country Profiles [15] and from two OECD data sources [16, 17]. MINDMAP aims to collate such policy data for the past 30 years, and earlier, when applicable. When longitudinal data was not available, we collected the latest available cross-sectional data. In addition, data has been collected on local mental health promotion and prevention policies through interviews with experts in MINDMAP cities [18].

## The MINDMAP process

To support cross-national research on ageing, mental well-being and the urban environment, the MINDMAP consortium adapted harmonization guidelines and software applications developed by Maelstrom Research [19, 20]. These tools have been employed under similar collaborative health research projects such as BioSHaRE [21], InterConnect [22], and the Canadian Partnership for Tomorrow Project [23]. Seven consecutives actions are being undertaken to establish an integrated database infrastructure allowing analyses of individual- and area-level data for research in ageing, mental well-being, and the urban environment (Fig. 2).

## Define research questions

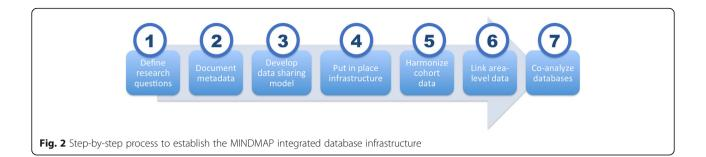
As a first step, MINDMAP consortium investigators identified a number of research questions addressing the variation in mental well-being and disorders in old age, both within cities as well as between cities and exploring how environments and policies at different levels might influence mental well-being in later life. Table 2 shows main research questions to be answered with the integrated database infrastructure. In addition, more detailed domain-specific research questions were defined, to be explored by each work package (Additional file 2).

### Document metadata

The design of participating studies and the data they collect were documented on a web-based platform [24]. This platform includes a search and query interface allowing MINDMAP investigators to quickly and easily identify studies collecting data items required to answer specific research questions. Questionnaires, standard operating procedures, and data dictionaries were also documented within the platform so that heterogeneity of data collection instruments could be properly assessed. Area-level urban characteristics as well as local and national policies of interest are also being documented.

#### Develop data sharing and publication guidelines

In order to establish basic governing principles for the consortium, MINDMAP principal investigators drafted guidelines covering access and usage of cohort study data and publication of results. First, each cohort study's regular data access procedures will be respected, including the submission of access applications and obtainment of all required approvals from ethical review boards. Second, only data relevant to answer MINDMAP research questions is being requested. Third, after receiving all necessary approvals, these subsets of cohort study data will be hosted on firewall-protected servers. Participating studies



were given the option of transferring a subset of their data to the coordinating centre's (Erasmus MC) server or installing a local server at their home institution. Fourth, the MINDMAP coordinating team and cohort representatives will review each manuscript proposal. At this point, cohort representatives will need to confirm that they agree to the use of their data for a given manuscript, and will be able to opt-out if they wish. Lastly, a publication agreement was adopted to describe the authorship and acknowledgement guidelines relevant to work generated in connection with MINDMAP.

#### Put in place IT infrastructure

Given potential restrictions related to sharing of individual-level data, a distributed database infrastructure was put in place to support data harmonization and cross-study analyses (Fig. 3). As such, a primary data server was installed at Erasmus Medical Centre in Rotterdam (the MINDMAP coordinating centre) to host datasets from studies whose policies allow the physical transfer of data to a third party. Cohort studies with more restrictive data sharing rules were given the option of installing secondary data servers in their own institution, which would be remotely accessible via encrypted connections (using HTTPS). Finally, a central analysis server running RStudio [25] was set up and allows authenticated MINDMAP staff and investigators to securely access firewall-protected data on the primary and secondary data servers (see step 7 below).

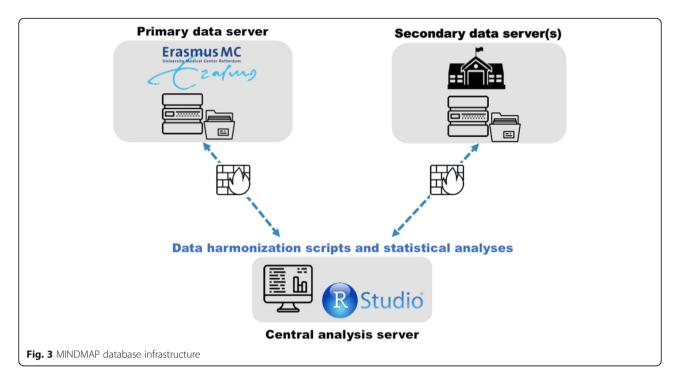
**Table 2** Main MINDMAP research questions to be answered with the integrated database infrastructure

- 1. How do variations across cities in mental well-being and cognitive outcomes in later life relate to urban environments, and how do they impact on co-morbidities?
- 2. How does the urban environment modify genetics and biomarkers as a potential mechanism through which features of the urban environment contribute to psychopathology in later life?
- 3. How do urban environmental characteristics influence mental well-being and cognitive outcomes in later life by shaping lifestyle behaviours?
- 4. How do psychosocial urban determinants influence mental well-being in later life?
- 5. How do 'health-in-all' and mental health prevention policies impact the mental well-being of older urban residents?

#### Harmonize cohort data

MINDMAP research teams were assigned specific domains of information to harmonize across all MINDMAP cohort studies. Assignment of data harmonization work was based on the expertise of the investigators at participating institutions. University College London is responsible for mental well-being and cognitive outcomes harmonization, Vrije Universiteit Amsterdam (VU) University Medical Centre was assigned social factors and perceived environment variables harmonization, Erasmus Medical Centre, in collaboration with McGill University Health Centre, is harmonizing socioeconomic variables, multi-morbidities and health behaviours variables. Finally, biomarker data is harmonized by McMaster University (for details on the domains of information, see Additional file 3).

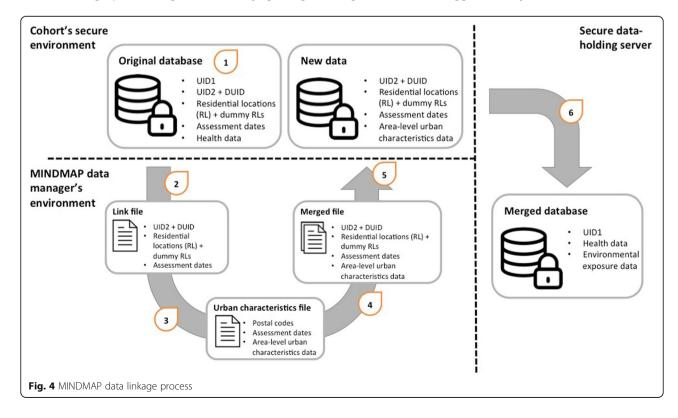
Research teams began by reviewing the variables collected by each cohort study and related documentation (e.g. questionnaire(s), standard operating procedures, data dictionaries) for their assigned domain, and identifying missing information or highlighting unclear variable definitions, codes, or values. Targeted variables for harmonization are then defined (e.g. current cigarette consumption - categorical: yes (coded as 1) or no (coded as 0); pack-years of smoking - continuous variable) and documented in a central MINDMAP GitHub repository. The choice and specific definitions of targeted variables is determined by the research questions that they will help to address and the actual data collected by each cohort. Once defined, the potential for each cohort to generate target variables is assessed. Next, data harmonizers develop data transformation scripts to generate common-format variables in RStudio [25] on the password protected central analysis server. Decisions made and harmonization scripts applied for each studyspecific dataset are documented using cohort-specific RMarkdown documents [26] in the publicly-accessible MINDMAP GitHub repository, thereby making data transformation decisions open and transparent. Lastly, quality control checks are conducted on harmonized variables by comparing the distribution and counts of harmonized datasets to the data originally collected by each study.



#### Link area-level data

Addresses and postal codes of cohort participants will be used to link urban environmental characteristics and policy data (i.e. area-level data) to harmonized cohort data (Fig. 4). Given that the utilization of residential locations in research projects compromises study participants'

privacy, the georeferenced information will be blinded in a step-by-step process. Firstly, the cohort data manager will generate new unique identifiers (UID2) for all individuals in cohort studies along with dummy (i.e. random) identifiers (DUID) and residential locations (home address or postal code) for approximately 5% of the total cohort



study's sample (more if preferred). Second, a *Link file* containing UID2 and residential locations (RL) as well DUID and dummy RLs will be sent to the MINDMAP data manager. Third, MINDMAP will prepare a clearly documented *Urban characteristics file* to be merged with the *Link file*. Fourth, the *Link file* and *Environmental exposures* file will be merged into the *Merged file* using residential locations and dates of assessment. The resulting dataset is then sent back to the data manager of the cohort study who deletes all addresses. Lastly, the merged data is made available through the data infrastructure (either on the primary data server or a secondary data server).

### Co-analyse integrated data

Using a web browser and secure internet connection, authenticated MINDMAP researchers can login to the central analysis server outlined in step four and conduct on-demand statistical analyses on geographically distributed firewall-protected databases using the RStudio web interface. While some studies have given permission for individual-level data to be analysed by MINDMAP investigators, others have restricted data access to aggregatelevel information. For all analyses that include cohort studies prohibiting the use of individual-level data, the DataSHIELD approach is used [27, 28]. Under Data-SHIELD, analysis requests are sent from the central analysis computer to the harmonized data held on the data servers. Computation is done simultaneously but in parallel on each data server linked by non-disclosive summary statistics. Individual-level cohort data thereby stay on their respective data server described in step four above.

Unlike experimental data, in our observational design, exposure to environmental and individual risk factors cannot be assumed to be randomly assigned [29, 30]. This is a challenge for research on the impact of the urban environment on health. To minimize risks of bias as much as possible with the available data, MINDMAP will capitalise on recent advances in causal inference and causal mediation methods, particularly derived from econometric and policy evaluation [29]. Because of the impossibility to randomize many of the key environmental determinants of mental well-being, quasi-experimental approaches applied to longitudinal data will provide the basis for the identification of causal effects. These techniques will include instrumental variables, regression discontinuity, and difference-in-differences approaches [31], which exploit naturally occurring changes in the environment, including policy reforms, to identify their causal effect on mental well-being. For example, the introduction of the free bus pass in England in 2006, a transportation policy, has been linked to increased physical activity and reduced obesity [32, 33]. Similar evaluations could be carried for the impact of policy reforms in the domains of housing,

which affect the living arrangements of older people; pension policies, which influence the financial well-being of urban older dwellers; mental health promotion programmes that target the mental health of older people in cities; and environmental policies that affect access to outdoor and meeting spaces, lightening and walkability. MINDMAP will aim to implement policy evaluation studies to examine how some of these policies affecting older people living in MINDMAP cities may influence their mental health, with the aim of identifying transferrable lessons.

#### **Discussion**

The MINDMAP project aims to identify the opportunities and challenges posed by the urban environment for the promotion of mental well-being and cognitive function in later life. MINDMAP aims to achieve its research objectives by bringing together longitudinal studies from 11 countries covering over 35 cities linked to databases of area-level environmental exposures and social and urban policy indicators. The infrastructure supporting integration of this data will allow multiple MINDMAP investigators to safely and remotely co-analyse individual-level and area-level data through a single platform.

The MINDMAP project has several important strengths. Integrating data from cohort studies in multiple cities and across various exposure or policy databases allows examining the role of contextual determinants on variations in mental well-being across different populations. It also increases variations across these contextual determinants and it raises sample sizes and statistical power and, because the data is pooled from different regions and jurisdictions, allows exploring the effect of policy on mental well-being. The harmonization approach and tools that are employed by the project have been methodically developed by Maelstrom Research [19, 20] and put to use in similar research collaborations [21–23]. These tools and approaches have been adapted to accommodate the specific needs of the MINDMAP project and ensure that all aspects of the harmonization project are carried out in a uniform, open, and methodical way to optimize the validity of the research results and transparency of the methodology. Moreover, the research teams contributing to the project bring a wide range of experiences and expertise that complement each other.

The integration of different data sources from different countries also present several challenges. Firstly, different questions and scales have been used within the participating cohort studies to measure similar underlying concepts. For some measures, harmonizing across the cohort studies is relatively straightforward (e.g. simple algorithmic transformations or calibrations). However, for measures such as mental well-being outcomes, this process is more complex, requiring the application of

statistical modelling (e.g. standardization, latent variable or multiple imputation) [11]. Further, in many instances not all variables can be harmonized and constructed for all participating studies, because this might compromise the quality of the constructed variables. Secondly, all environmental data needs to be methodically checked for accuracy, completeness (e.g. missing roads), and geocoding or projection errors (e.g. a road is projected next to the real location of the road) to ensure the validity of the data. Furthermore, there is often a lack of historical data due to rapid changes in geographical information system (GIS) techniques and the tendency to only publish the most recent data by many of the sources publishing geospatial data. Extensive efforts are therefore needed to obtain high quality historical measures of environmental exposures. Thirdly, linking environmental data to cohort data can lead to privacy concerns when not dealt with properly. To prevent this, we developed a process to link the environmental data to cohort data that protects participant privacy by isolating residential addresses from privacy sensitive health data. Finally, integrating data from 10 longitudinal studies requires extensive coordination. Streamlining this process while respecting each study's guidelines and regulations necessitates considerable time investments and meticulous planning.

MINDMAP is a novel research collaboration which is combining population-based cohort data with publicly available datasets not typically used for ageing and mental well-being research. Integration of various data sources and observational units into a single platform will facilitate multilevel analyses exploring the influence of individual-and area-level determinants of mental well-being. In the end, this infrastructure will help to explain the differences in ageing-related mental and cognitive disorders both within as well as between cities around the world and assess the causal pathways and interactions between the urban environment and the individual determinants of mental well-being and cognitive ageing in older adults.

#### **Additional files**

Additional file 1: MINDMAP research teams. (DOCX 26 kb)

Additional file 2: Structure of the MINDMAP project. (DOCX 219 kb)

Additional file 3: Overview of data. (DOCX 31 kb)

## Abbreviations

CANUE: Canadian urban environmental health research consortium; CLSA: Canadian longitudinal study on ageing; DUID: Dummy unique identifier; GIS: Geographical information system; GLOB: Health and living conditions of the population of eindhoven and surroundings (Gezondheid en levens omstandigheden bevolking eindhoven en omstreken); HAPIEE: The health, alcohol and psychosocial factors in eastern Europe study; HUNT: Nord-trøndelag health study (Helseundersøkelsen i Nord-Trøndelag); LABREF: Labour market reforms; LASA: Longitudinal aging study Amsterdam; LUCAS: Longitudinal urban cohort ageing study; MESA: Multi-ethnic study of

atherosclerosis; RECORD: Residential environment and CORonary heart disease study; RL: Residential locations; RS: Rotterdam study; SIED: Social insurance entitlements dataset; TLS: Turin longitudinal study; UID1: Unique identifier - original; UID2: Unique identifier - new; US: United States (of America); VU: Vrije Universiteit Amsterdam

#### Acknowledgements

None.

#### **Funding**

MINDMAP is funded by the European Commission HORIZON 2020 research and innovation action 667661.

#### Availability of data and materials

The datasets generated in the context of the MINDMAP project are not publicly available due to study participant privacy considerations. However, data access can be requested from the individual cohort studies via the respective data access procedures in place.

#### Authors' contributions

MAB and DD coordinate the construction of the MINDMAP integrated database infrastructure. Together they drafted and critically reviewed the full manuscript. FJVL and MA coordinate the MINDMAP project and IF coordinated the development of the Maelstrom Research tools and guidelines that are used for the harmonisation and analysis of the data. MAB, JMN, ENR and EC contributed to the area-level data collection. FJVL, MB, BC, GC, UD, AVDR, MH, EG, SK, PM and PR were involved in the design of the study and contributed to the data collection of the included cohort studies. All authors have critically reviewed the manuscript. All authors read and approved the final manuscript.

#### Ethics approval and consent to participate

MINDMAP will do secondary analyses on the data collected within the participating cohort studies. All participating cohort studies have originally received consent of the participants and ethical approval from their respected institutions: LASA received ethical approval by the Medical Ethical Committee of the Vrije Universiteit medisch centrum. HUNT received ethical approval from the Regional Committee for Medical Research Ethics, Mid-Norway. In addition, MINDMAP specific approval was received from the same committee. RECORD received ethical approval from the Commission Nationale de l'Informatique et des Libertés. LUCAS received ethical approval from the Ethik-Kommission der Ärztekammer Hamburg. Additional MINDMAP specific ethical approval has been received from the same committee. Furthermore, MINDMAP specific consent is requested from the participants in the latest wave of LUCAS. HAPIEE received ethical approval from the Joint UCL/UCLH Committees on the Ethics of Human Research. Furthermore, all local institutes also provided ethical approval (the Jagiellonian University's Committee on the Ethics of Clinical Research, the Kaunas Regional Biomedical Research Ethical Committee, and the Institution Ethical Commission of the Czech Republic - National Institute of Public Health). The Rotterdam study has received ethical approval from the Medical Ethical Committee of Erasmus MC. The GLOBE study has received a declaration of no objection from the same committee. CLSA has received ethical approval from the Hamilton Integrated Research Ethics Board. MESA was approved by the institutional review boards of all participating institutions (Johns Hopkins University, Northwestern University, Wake Forest University, University of California at Los Angeles, Columbia University, University of Minnesota) as well as the National Heart, Lung and Blood Institute.

## Consent for publication

Not applicable.

### **Competing interests**

The authors declare that they have no competing interests.

#### **Publisher's Note**

Springer Nature remains neutral with regard to jurisdictional claims in published maps and institutional affiliations.

#### **Author details**

<sup>1</sup>Department of Public Health, Erasmus MC, University Medical Center Rotterdam, P.O. Box 2040, 3000, CA, Rotterdam, The Netherlands. <sup>2</sup>Research Institute of the McGill University Health Centre, Montreal, Canada. <sup>3</sup>Swiss

Tropical and Public Health Institute, Basel, Switzerland. <sup>4</sup>University of Basel, Basel, Switzerland. <sup>5</sup>Department of Global Health and Social Medicine, King's College London, London, UK. <sup>6</sup>Department of Epidemiology and Public Health, University College London, London, UK. <sup>7</sup>Inserm, UMR\_S 1136, Pierre Louis Institute of Epidemiology and Public Health, Paris, France. <sup>8</sup>Sorbonne Universités, UPMC Univ Paris 06, UMR\_S 1136, Pierre Louis Institute of Epidemiology and Public Health, Paris, France. <sup>9</sup>Epidemiology Unit, ASL TO3, Piedmont Region, Grugliasco, Turin, Italy. 10 Department of Clinical and Biological Science, University of Turin, Turin, Italy. <sup>11</sup>Geriatrics Centre, Scientific Department at the University of Hamburg, Hamburg, Germany. 12 Albertinen-Haus, Hamburg, Germany. 13 Drexel University Dornsife School of Public Health, Philadelphia, PA, USA. 14 Department of Epidemiology and Biostatistics, EMGO+ Institute for Health and Care Research, VU University Medical Center, Amsterdam, The Netherlands. <sup>15</sup>Department of Social Policy, London School of Economics and Political Science, London, UK. 16HUNT Research Centre, Department of Public Health and General Practice, Faculty of Medicine, Norwegian University of Science and Technology (NTNU), Levanger, Norway. <sup>17</sup>Levanger Hospital, Nord-Trøndelag Hospital Trust, Levanger, Norway. <sup>18</sup>Population Research Unit, Department of Social Research, University of Helsinki, Helsinki, Finland. <sup>19</sup>Canadian Longitudinal Study on Aging, Department of Health Research Methods, Evidence and Impact, McMaster University, Hamilton, Canada. <sup>20</sup>Department of Human Geography and Spatial Planning, Utrecht University, Utrecht, The Netherlands.

Received: 30 September 2017 Accepted: 4 January 2018 Published online: 19 January 2018

#### References

- Whiteford HA, et al. Global burden of disease attributable to mental and substance use disorders: findings from the global burden of disease study 2010. Lancet. 2013;382(9904):1575–86.
- The World Bank Group. Urban population (% of total). 2017 [cited 2017 15 September]. Available from: https://data.worldbank.org/indicator/SP.URB. TOTL.IN.ZS.
- Infrastructure for spatial information in Europe. INSPIRE Knowledge Base. 2017 [cited 2017 15 September].
- European Data Portal. European Data Portal. 2017 [cited 2017 15 September]. Available from: https://www.europeandataportal.eu/.
- European Environment Agency. European urban atlas. 2010. Available from: https://www.eea.europa.eu/data-and-maps/data/copernicus-land-monitoring-service-urban-atlas. [cited 2018 15 January].
- The Canadian Urban Environmental Health Research Consortium. CANUE. 2017 [cited 2017 15 September]; Available from: http://www.canue.ca/.
- Diez Roux AV, et al. The impact of neighborhoods on CV risk. Glob Heart. 2016;11(3):353–63.
- The Swedish Institute for Social Research. Social insurance entitlements dataset (SIED). 2017 [cited 2017 15 September]. Available from: http://www.spin.su.se/datasets/sied.
- Turrini A, et al. A decade of labour market reforms in the EU: insights from the LABREF database. IZA J Labor Policy. 2015;4(1).
- European Commission. Eurostat. 2017 [cited 2017 15 September]. Available from: http://ec.europa.eu/eurostat/data/database.
- Organisation for Economic Co-operation and Development. Long term care database. 2017 [cited 2017 15 September]; Available from: http://www.oecd. org/els/health-systems/long-term-care.htm.
- European Commission. Eurostat Urban Audit. 2015 [cited 2017 15 September]. Available from: http://ec.europa.eu/eurostat/web/cities/data/ database
- Organisation for Economic Co-operation and Development. Metropolitan indicators database. 2017 [cited 2017 15 September]. Available from: https://stats.oecd.org/Index.aspx?DataSetCode=CITIES.
- World Health Organization. European health for all database (HFA-DB). 2016 [cited 2017 15 September]. Available from: http://data.euro.who.int/hfadb/.
- World Health Organization. Mental Health Atlas 2017 [cited 2017 15 September]. Available from: http://www.who.int/mental\_health/evidence/ atlasmnh/en/.
- Organisation for Economic Co-operation and Development. Health statistics. 2017 [cited 2017 15 September]; Available from: http://www.oecd.org/health/health-statistics.htm.

- Organisation for Economic Co-operation and Development. Health systems characteristics survey. 2017 [cited 2017 15 September]. Available from: http://qdd.oecd.org/subject.aspx?Subject=hsc.
- Neumann L, et al. The MINDMAP project: mental well-being in urban environments: design and first results of a survey on healthcare planning policies, strategies and programmes that address mental health promotion and mental disorder prevention for older people in Europe. Z Gerontol Geriatr. 2017;50(7):588–602.
- Fortier I, et al. Maelstrom research guidelines for rigorous retrospective data harmonization. Int J Epidemiol. 2017;46(1):103–5.
- Doiron D, et al. Software application profile: opal and mica: open-source software solutions for epidemiological data management, harmonization and dissemination. Int J Epidemiol. 2017;46(5):1372–8.
- Doiron D, et al. Data harmonization and federated analysis of populationbased studies: the BioSHaRE project. Emerg Themes Epidemiol. 2013;10(1): 12
- InterConnect. InterConnect: global data for diabetes and obesity research.
  2017 [cited 2017 15 September]. Available from: http://www.interconnect-diabetes.eu/.
- Borugian MJ, et al. The Canadian Partnership for Tomorrow Project: building a pan-Canadian research platform for disease prevention. Can Med Assoc J. 2010;182(11):1197–201.
- Maelstrom Research. MINDMAP promoting mental well-being and healthy ageing in cities. 2017 [cited 2017 15 September]; Available from: https:// www.maelstrom-research.org/mica/network/mindmap.
- RStudio. RStudio open source and enterprise-ready professional software for R. 2016 [cited 2017 15 September]. Available from: https://www.rstudio. com/.
- RStudio. R Markdown. 2016 [cited 2017 15 September]. Available from: http://rmarkdown.rstudio.com/.
- 27. Gaye A, et al. DataSHIELD: taking the analysis to the data, not the data to the analysis. Int J Epidemiol. 2014;43(6):1929–44.
- Wolfson M, et al. DataSHIELD: resolving a conflict in contemporary bioscience–performing a pooled analysis of individual-level data without sharing the data. Int J Epidemiol. 2010;39(5):1372–82.
- 29. Dunning T. Natural experiments in the social sciences: a design-based approach. Cambridge: Cambridge University Press; 2012.
- Glymour MM. Policies as tools for research and translation in social epidemiology. In: Berkman LF, Kawachi I, Glymour MM, editors. Social Epidemiology. New York: Oxford University Press; 2014. p. 452–277.
- Angrist JD, Pischke JS. Mostly harmless econometrics: An empiricist's companion. Woodstock: Princeton University Press; 2008.
- Webb E, et al. Free bus travel and physical activity, gait speed, and adiposity in the English longitudinal study of ageing. Am J Public Health. 2016;106(1): 136–42
- Webb E, Netuveli G, Millett C. Free bus passes, use of public transport and obesity among older people in England. J Epidemiol Community Health. 2012;66(2):176–80.
- Raina PS, et al. The Canadian longitudinal study on aging (CLSA). Can J Aging. 2009;28(3):221–9.
- Kamphuis CB, et al. Life course socioeconomic conditions, adulthood risk factors and cardiovascular mortality among men and women: a 17-year follow up of the GLOBE study. Int J Cardiol. 2013;168(3):2207–13.
- Peasey A, et al. Determinants of cardiovascular disease and other noncommunicable diseases in central and Eastern Europe: rationale and design of the HAPIEE study. BMC Public Health. 2006;6:255.
- 37. Krokstad S, et al. Cohort profile: the HUNT study, Norway. Int J Epidemiol. 2013;42(4):968–77.
- Huisman M, et al. Cohort profile: the longitudinal aging study Amsterdam. Int J Epidemiol. 2011;40(4):868–76.
- Dapp U, et al. The longitudinal urban cohort ageing study (LUCAS): study protocol and participation in the first decade. BMC Geriatr. 2012;12:35.
- Chaix B, et al. Cohort profile: residential and non-residential environments, individual activity spaces and cardiovascular risk factors and diseases—the RECORD cohort study. Int J Epidemiol. 2012;41(5):1283–92.
- Hofman A, et al. The Rotterdam study: 2016 objectives and design update. Eur J Epidemiol. 2015;30(8):661–708.
- Marinacci C, et al. The role of individual and contextual socioeconomic circumstances on mortality: analysis of time variations in a city of north west Italy. J Epidemiol Community Health. 2004;58(3):199–207.